

<u>NOTES:</u> Parcel boundaries are approximate and should not be considered legal descriptions. Maps are intended for study purposes only.

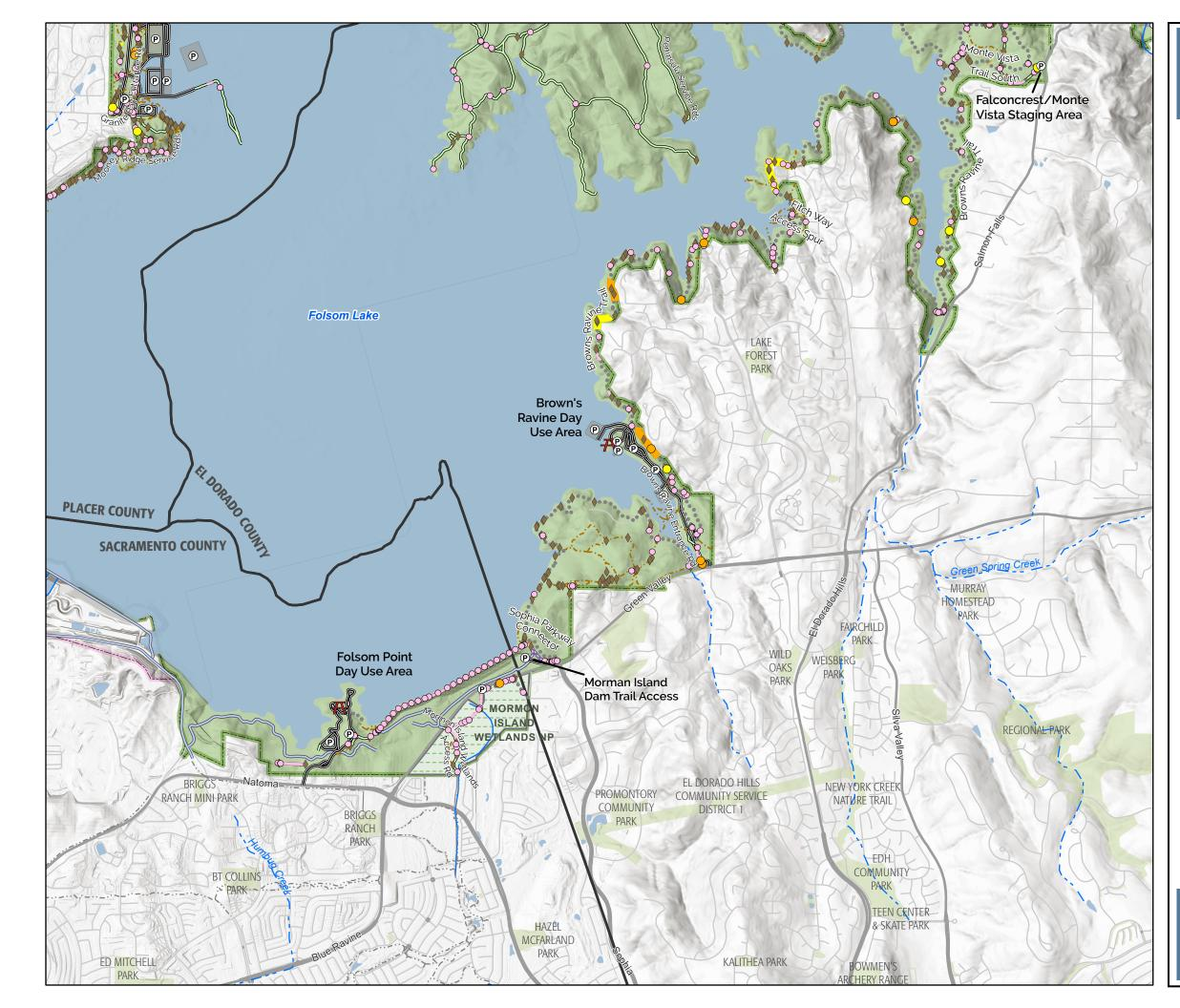
CALIFORNIA STATE PARKS GOLD FIELDS DISTRICT & STATEWIDE PLANNING & RECREATION SERVICES

Sources: California Dept. of Parks & Recreation; GreenInfo, Inc.; USGS

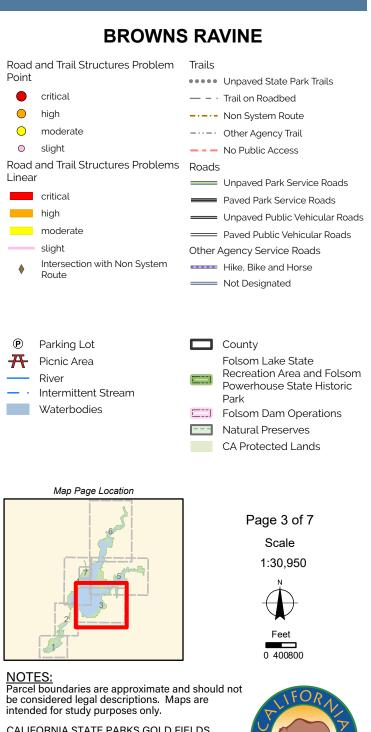
Date: 12/2/2021

### Folsom Area State Parks Road and Trail Management Plan

0 400 800



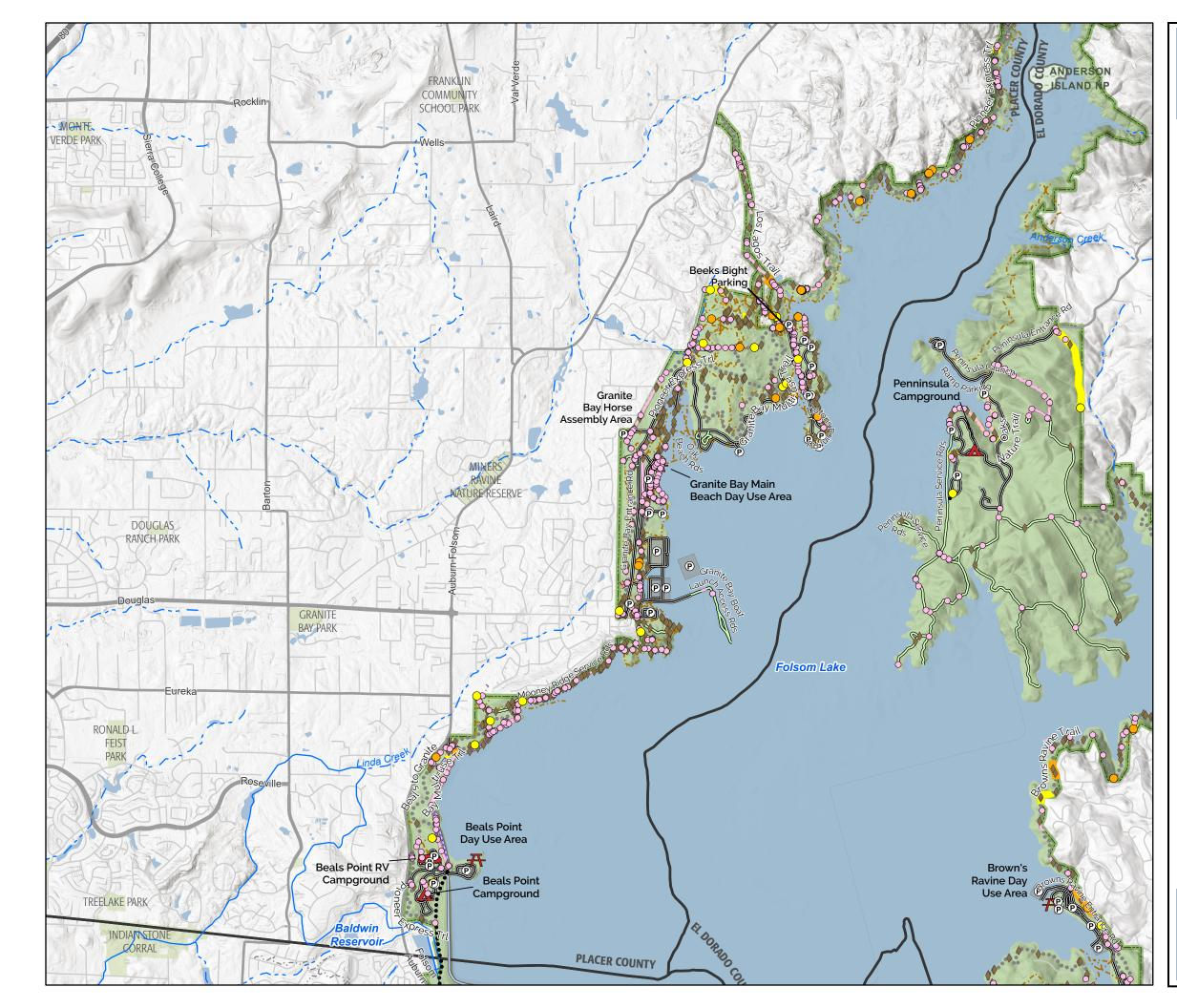
## Road and Trail Structure Problem Severity



CALIFORNIA STATE PARKS GOLD FIELDS DISTRICT & STATEWIDE PLANNING & RECREATION SERVICES

Sources: California Dept. of Parks & Recreation; GreenInfo, Inc.; USGS

Date: 12/2/2021



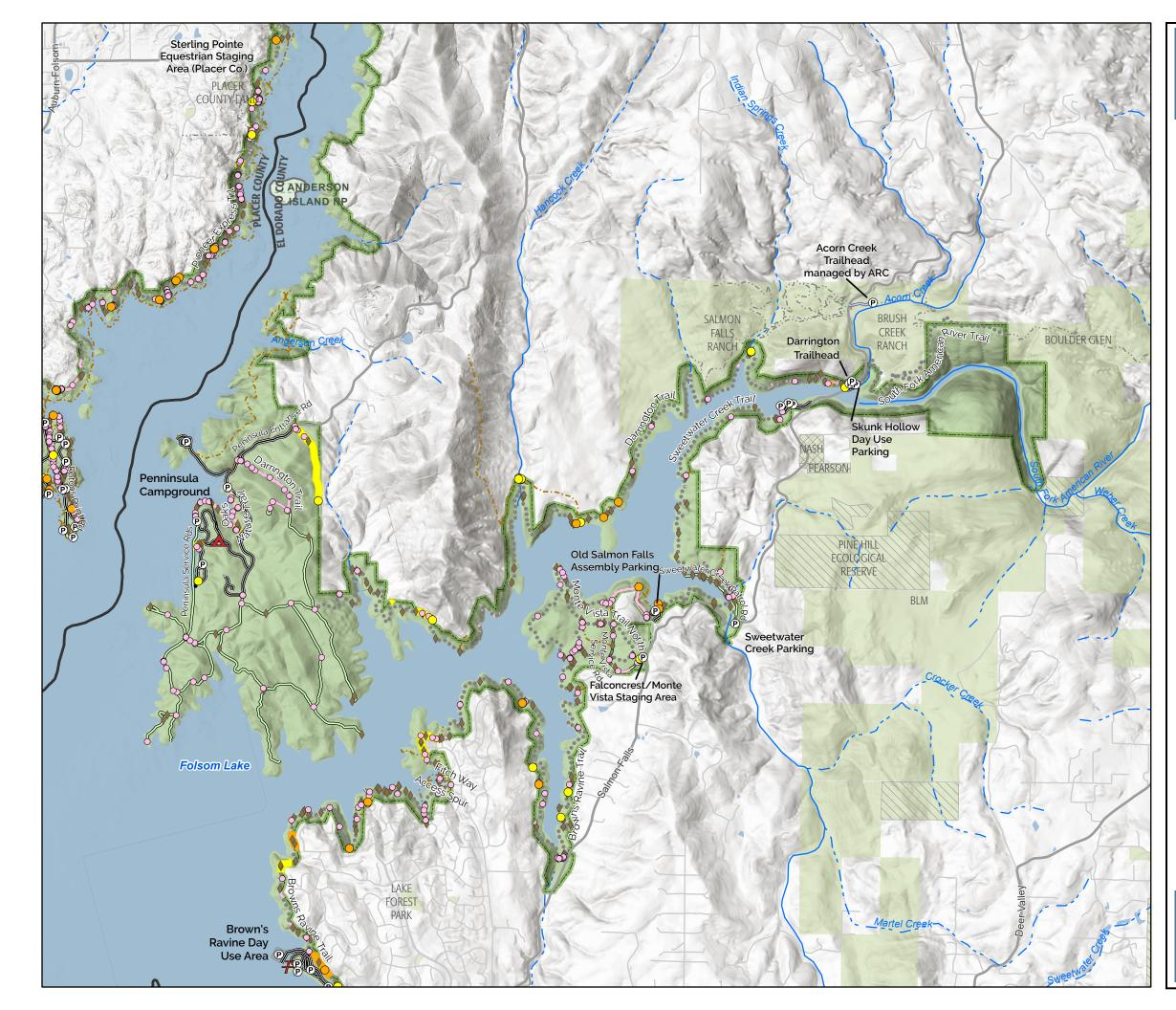
## Road and Trail Structure Problem Severity

#### **BEALS POINT / GRANITE BAY**

BLALS FOINT /	GRANITE DAT
Road and Trail Structures Problem	Trails
Point	••••• Unpaved State Park Trails
eritical	•••• Paved Park Trails
high	Accessible Trail
moderate	Non System Route
○ slight	Other Agency Trail
Road and Trail Structures Problems Linear	No Public Access
critical	
high	Unpaved Park Service Roads     Paved Park Service Roads
moderate	
slight	Unpaved Public Vehicular Roads
Intersection with Non System	Paved Public Vehicular Roads
Route	Other Agency Service Roads ——— Hike, Bike and Horse
	Not Designated
Parking Lot	County
A Picnic Area	Folsom Lake State
Camp Area, Tent Only	Recreation Area and Folsom
Camp Area with Hookups	Powerhouse State Historic Park
🛕 Developed Camp Area	Natural Preserves
River	CA Protected Lands
— · Intermittent Stream	Restricted Access
Waterbodies	
Map Page Location	
~~~~~~~~~~~~~~~~~~~~~~~~~~~~~~~~~~~~~~~	Page 4 of 7
2	-
	Scale
A Comment	1:35,590
	Ň
2	$\mathbf{A}$
	Feet
41	0 400800
NOTES: Parcel boundaries are approximate and should not be considered legal descriptions. Maps are intended for study purposes only.	
CALIFORNIA STATE PARKS GOLD FIELDS DISTRICT & STATEWIDE PLANNING & RECREATION SERVICES	
Sources: California Dept. of Parks & Recreation;	

Sources: California Dept. of Parks & Recreation; GreenInfo, Inc.; USGS

Date: 12/2/2021



# Road and Trail Structure Problem Severity

#### SOUTH FORK AMERICAN RIVER

Road and Trail Structures Problem	Trails	
Point	••••• Unpaved State Park Trails	
critical	•••• Paved Park Trails	
high	— – · Trail on Roadbed	
	Accessible Trail	
O slight	Non System Route	
Road and Trail Structures Problems	Other Agency Trail	
critical	Roads	
high	Unpaved Park Service Roads	
moderate	Unpaved Public Vehicular Roads     Paved Public Vehicular Roads	
slight	Other Agency Service Roads	
Intersection with Non System	Not Designated	
Route	Not Designated	
<ul> <li>Parking Lot</li> <li>Picnic Area</li> <li>Developed Camp Area</li> <li>River</li> <li>Intermittent Stream</li> <li>Waterbodies</li> </ul>	<ul> <li>County</li> <li>Folsom Lake State</li> <li>Recreation Area and Folsom</li> <li>Powerhouse State Historic</li> <li>Park</li> <li>Natural Preserves</li> <li>CA Protected Lands</li> <li>No Public Access</li> <li>Restricted Access</li> </ul>	
Map Page Location		
	Page 5 of 7 Scale 1:38,000 $\bigvee_{Feet}^{N}$ Feet 040@00	
<u>NOTES:</u> Parcel boundaries are approximate an be considered legal descriptions. Map intended for study purposes only.	d should not	
CALIFORNIA STATE PARKS GOLD FIELDS DISTRICT & STATEWIDE PLANNING & RECREATION SERVICES		
Sources: California Dept. of Parks & Recreation; GreenInfo, Inc.; USGS		
Date: 12/2/2021		
Folcom Aroa State Darke		

